

Paula Teles

from engineering infrastructure to the design of urban mobility





## 01 | New urban realities

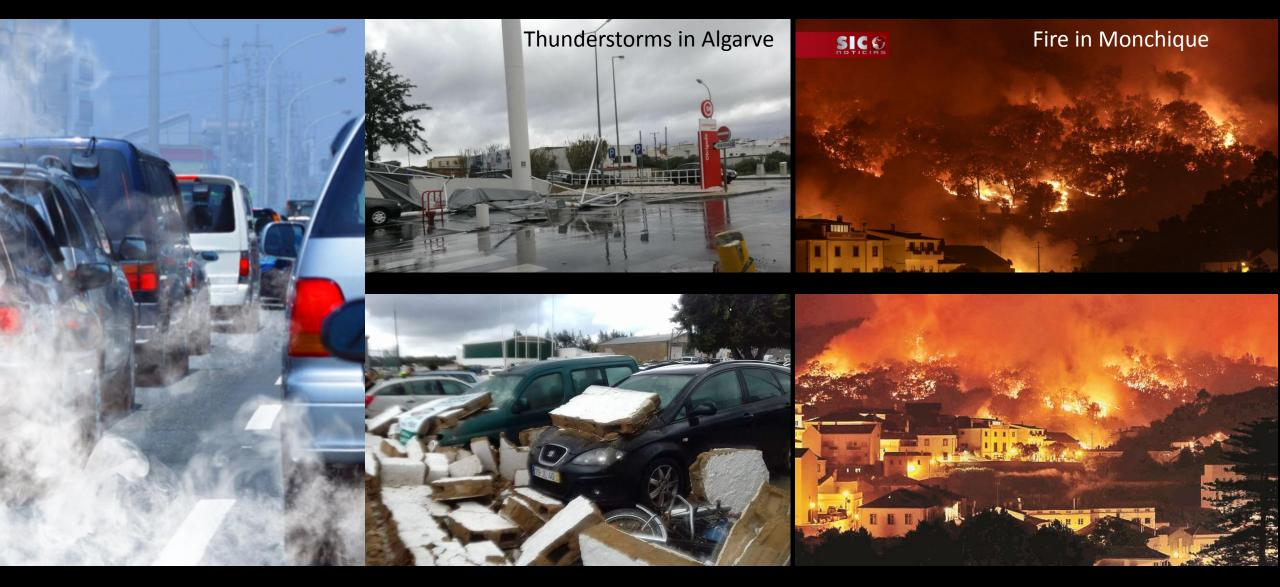







### 02 | New problems on the planet: climate changes

#### climate changes



decarbonization

## 03 New social changes



Work till old age ...





**Humanization - Inclusion** 

## 04 New solutions new mobilities



**Energetic transition – smart and sustainable cities** 



Smart City technology



Autonom Vehicle



**Electric Cars** 





hydrogen car



#### **Energetic transition – smart and sustainable cities**

#### The inversion of the concept The urban mobility paradigm

The balance between modes of transport



How the old traffic engineers saw the city

The importance of prioritizing modes of transportation in city design.



How cities should be drawn

### The inversion of the concept The urban mobility paradigm



#### **Good practices: Copenhagen**



# The inversion of the concept The urban mobility paradigm



#### Urban mobility in AML - Metropolitan Area of Lisbon



 $\star$  motorcycle + bike

# 05 | Urgency in Sustainable Urban Mobility Planning SUMP


#### **SUMP Themes**

RONMEN **CHARACTERIZATION AND DIAGNOSIS FORMATION GOALS AND STRATEGY OF INTERVENTION** URBAN **PROPOSALS AND** S **ACTION PROGRAM AWARENES** ۲ **PUBLIC PARTICIPATION MONITORING** The importance of interrelationship between themes

#### **GRONINGEN SUMP**

### GRONINGEN **CITY-REGION**

INNOVATIVE MEDIUM-SIZED EUROPEAN CITY

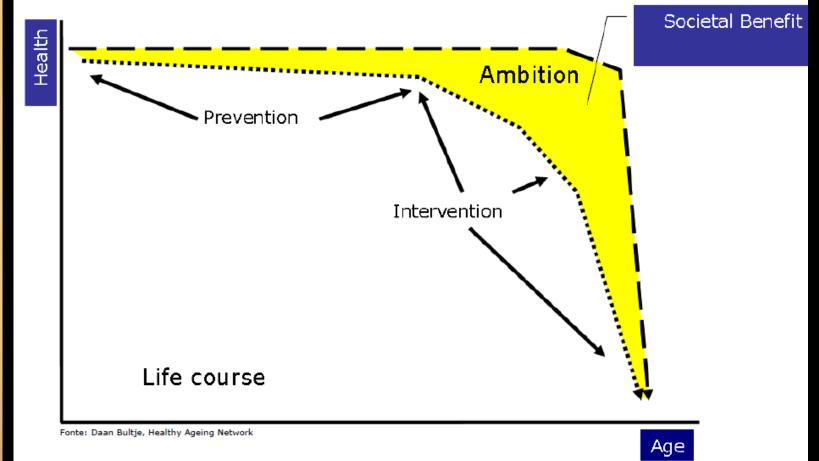


#### is in our veins!


50 years of integrative mobility planning, focusing on:

- Shift from traffic to quality of life
  An attractive, liveable and connected inner city

#### What do we mean by Healthy Ageing



### **GRONINGEN**. ZERO CARBON CITY 2025



#### **THE PLANS**













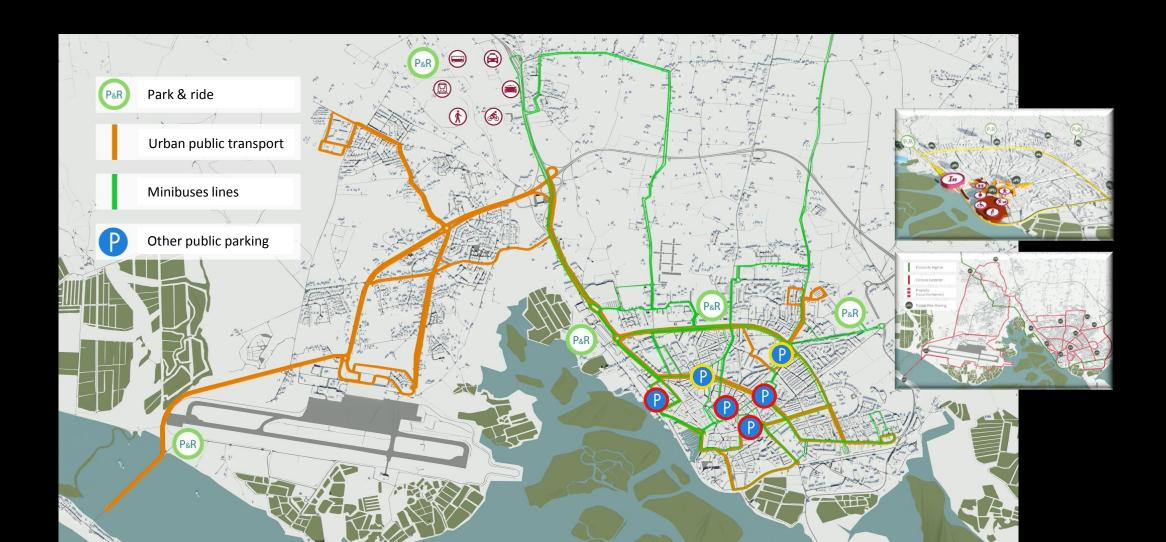






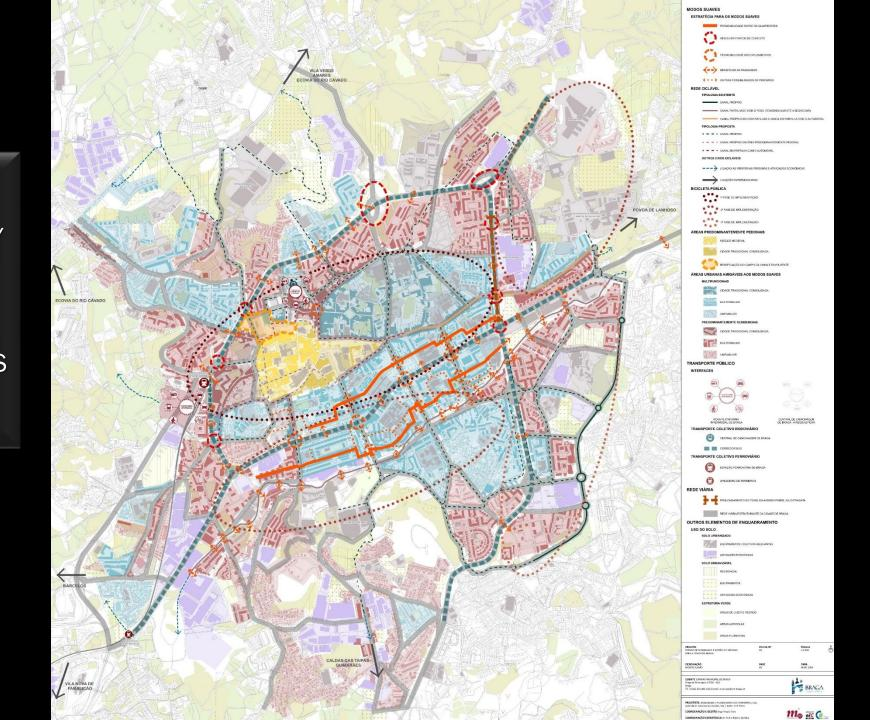
## **SUMP** faro

- IMPROVEMENT OF CITY'S RELATIONSHIP WITH RIA FORMOSA BY CHANGE OF RAILWAY
- NEW INTERFACE
- OLD VILLAGE QUALIFICATION AND URBAN REQUALIFICATION OF WATERFRONT



## **SUMP** braga

- NEW INTERFACE
- CONSTRUCTION OF THE WALKING AND CYCLING CITY
- ELIMINATE/MINIMIZE THE CAR INFRASTRUCTURE THAT CAUSES BARRIERS TO PEDESTRIANS AND CYCLISTS
- MOST HUMANIZED CITY -NEIGHBORHOODS ZONE 30



## 60% of trips worldwide

# <a href="#">a 8 Km</a>





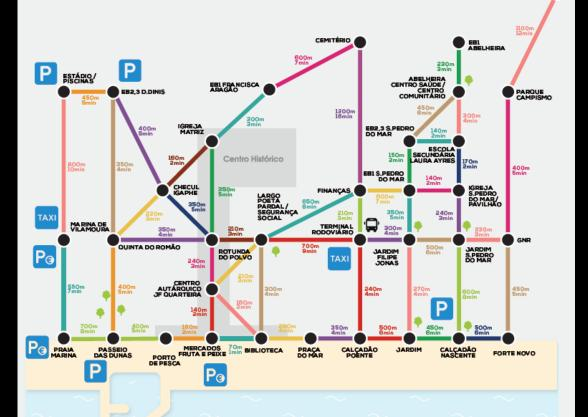
#### minute meter

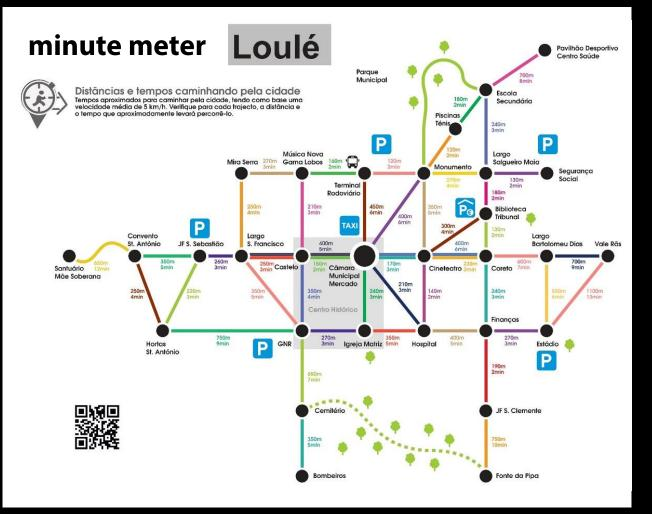




Distâncias e tempos caminhando

Tempos aproximados para caminhar pela cidade, tendo como base uma velocidade média de 5 km/h. Verifique para cada trajecto, a distância e o tempo que aproximadamente levará percorrê-lo.





# Distances and times walking the city



Plaza Mayor | Madrid Before and after



P Comércio, Lisbon Before and after

## 06 New challenges of Urban Mobility

## HUMANIZATION

## DECARBONIZATION





### **O7** Bet on Urban Design and Soft Modes

#### URBAN ACUPUNCTURE

#### Tactical Town Planning



#### URBAN ACUPUNCTURE\_LISBON – RUA NOVA DO CARVALHO


Problematic streets turned into living areas





## The bet on walkable city





Urban and architectural barriers

## Good practices of walkable cities and quality of urban ambience

















## The bet on the cycling city

















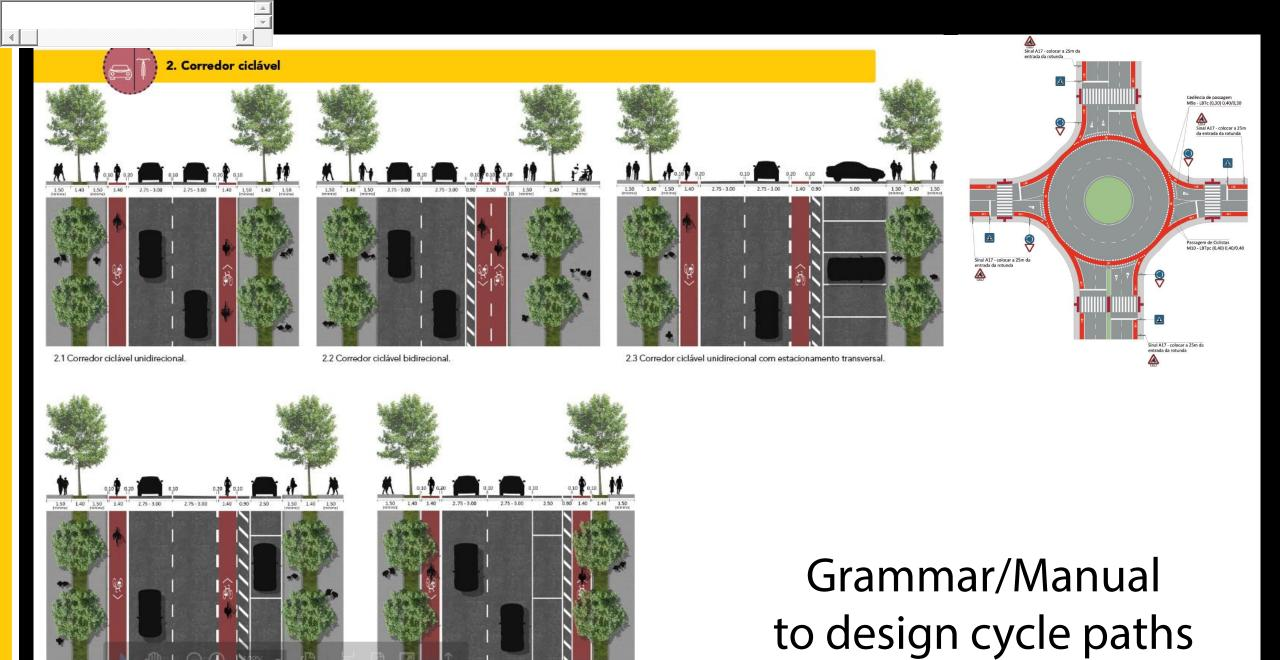









grammar to draw cycling cities



2.4 Corredor ciclável unidirecional com estacionamento longitudinal.

2.5 Corredor ciclável unidirecional entre o estacionamento e o passeio.



Good practices of cycling cities









PAULA TELES paulateles.pt

Thank you for your attention